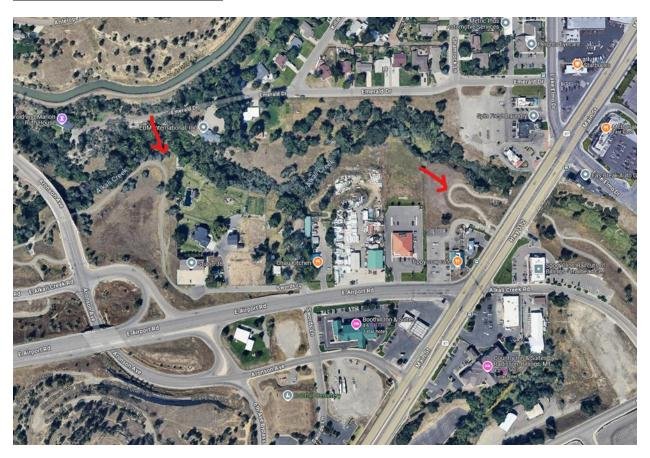
Proposed FY26 UPWP Project Locations

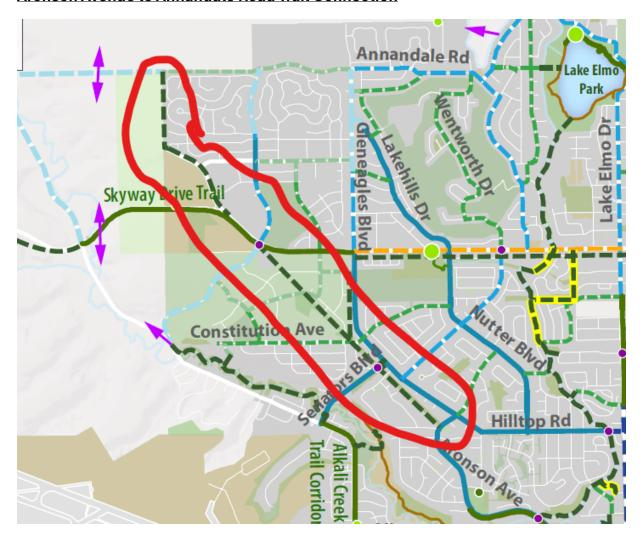
Alkali Creek Trail Connection



Downtown to Billings Heights Connection

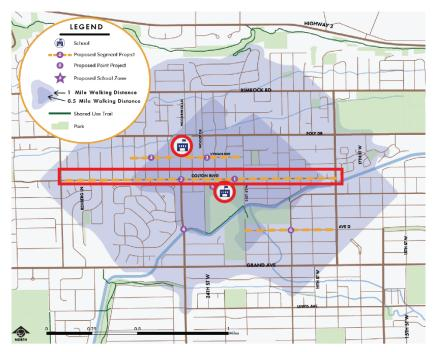


Aronson Avenue to Annandale Road Trail Connection



Additional Safe Routes to School Evaluation and Public Input – St. Francis/Poly Drive & Medicine Crow

Proposed Projects Map at St. Francis Catholic School and one at Poly Drive Elementary



Proposed Projects Map at Medicine Crow Middle School

